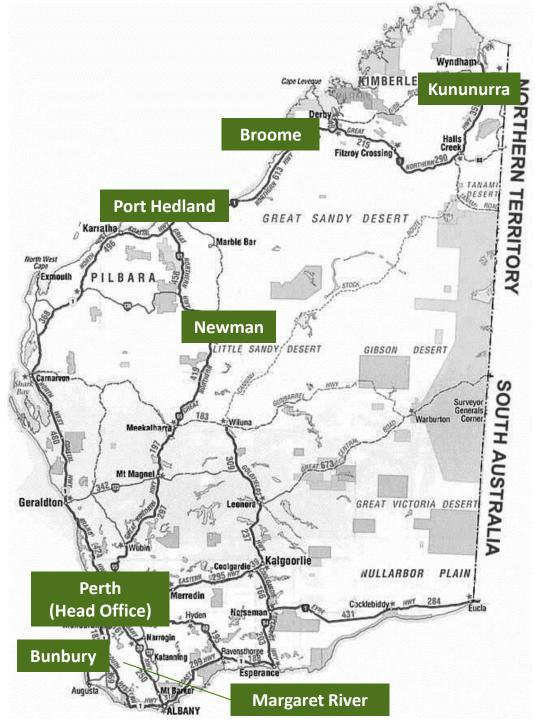




McMullen Nolan Group - celebrating 25<sup>th</sup> anniversary in 2014

Multi-disciplined spatial company
with more than 130 employees
providing industry leading survey and
geophysical services across
Western Australia and beyond via our
strategic office locations.





### AERIAL, MOBILE and TERRESTRIAL LASER SCANNING – MNG does it all





### **SAFETY and ACCURACY**

#### Flying, Driving or Indoors we are accurate, quick and non-invasive

#### Aerial Survey -

- Survey large areas with no disruption and no intrusion onto private property.
- Minimise confrontation and risk.

#### Mobile Survey

- No road closures
- Safe working conditions within a vehicle travelling at legal road speeds and following all the road rules.

#### Terrestrial and PLS

- Minimal disruption
- Work from safe areas and scan from a distance
- Fast compared to other methods



### **INFORMATION DENSITY**

Flying, Driving or Indoors we collect a huge amount of accurate data

### **Benefits of Laser Scanning**

- Massive amounts of data
- Rapid collection
- Extract to CADD in the office
- Use and Re-use the data for multiple solutions
- Visualise the real world




# Aerial orthophoto with Scanner






# Aerial Laser Scan (3D)






### Cross section through tree





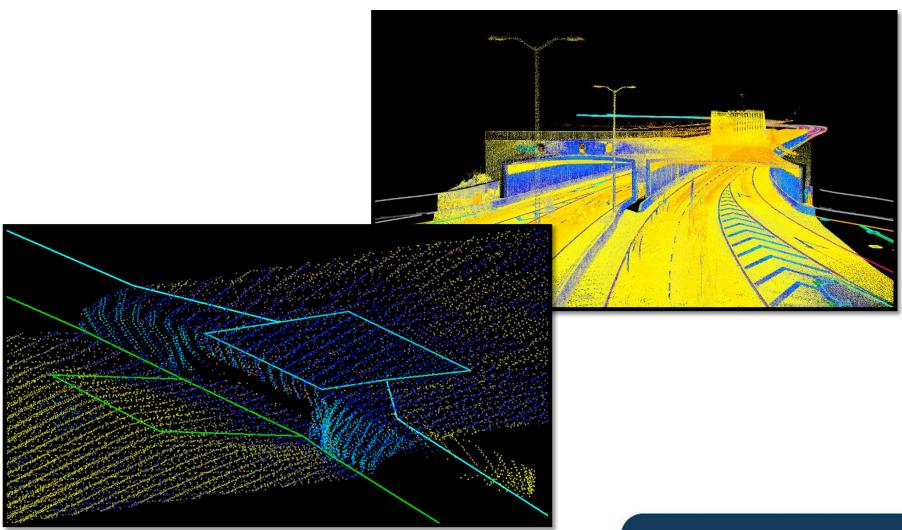


### Contours 0.25m





# Dumbing down the data - CADD





### **Laser Scanning**

- Cost Effective
- Rich in information
- Survey Accurate
- Fast
- Safe
- Minimise disruptions

# **THANK YOU**

