

## Public Realm Design Guidelines OVERVIEW 2015



### Why is it Important?

- The **Public Realm** belongs to everyone
- High quality public places are vital for creating harmonious, socially inclusive communities
- The Public Realm should not be seen in isolation but in the context of its adjacent buildings, their uses and its location in a wider network of public and private space.





### What's it all about?

- Public Realm Design Guidelines are comprehensive and user friendly documents that inform the design and assessment process for all public areas
- They reinforce the Vision for the place and ensure consistency of quality and aesthetics in the delivery of a project over its lifespan
- They form the link between the place Vision and implementation, delivering a 'road map' that ensures project aspirations are realised on the ground





### Who Benefits?



Land Owners Gives certainty of surrounding development quality and sets the DCP expectations



Designers Gives briefing framework and sets expectations Approval Authorities Clear guidelines for assessment and approval

#### **Community** Ensures delivery of a public realm that is consistent, authentic and timeless

urbis

New Yorkson

### **Key Objectives**

- To provide a basis for Council to review and maintain design standards across a subject area or precinct.
- To demonstrate a commitment to best practice in planning and design.
- To provide a **framework** upon which more detailed design and delivery processes can be built.
- Synthesise key research findings and identify influences, drivers and considerations for the public realm
- To establish an accountable and transparent process for public realm design, delivery, management, maintenance and handover to all stakeholders in the process.
- To ensure a consistent approach to planning and design for individual developments over time and across the subject area.





# Structure



### **Public Realm Guidelines Structure**

[A]

[B]

#### OPERATION DOCUMENT STATEMENT, DOCUMENT USE GUIDELINES AND EXPLANATORY NOTES

#### CONTEXT AND THEME

Overall Masterplan Thematic Elements. Character areas and themes that unify and define each precinct. Each precinct to be defined by its character and include reference imagery.

	(1) robb jetty		(2) HILLTOP		(3) foreshore		(4) power station	
[C]		1	define typical des e Interpretation, S	-			• • • • • • • • • • • • • • • • • • •	scape and
	U		nce criteria estab nplar products ref		public realm ele	ements - fur	niture, lighting, h	ardworks,



# Application and Principles




### **Public Realm Guidelines Structure**



0.1 Introduction0.2 Application0.3 Relationship to other documents

0.4 Timing of Use of PRDG

0.5 Planning Framework0.6 Operation0.7 Development Vision0.8 Application Process



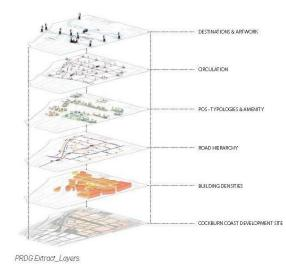
### **Context and Principles**

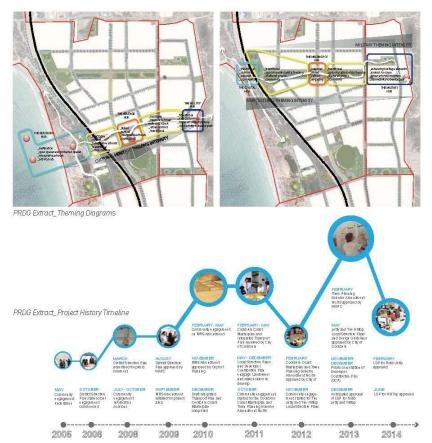
#### **Public Realm Principles**

- Place
- Activity
- Multifunctional and Adaptable
- Social Interaction
- Health and Wellbeing
- Connectivity
- Identity
- Water Sensitive Urban Design
- Infrastructure
- Environmental Sustainability
- Economic Sustainability



- 0.9 Project History
- 0.10 Context
- 0.11 Master Plan
- 0.12 Layers
- 0.13 Precincts
- 0.14 Themes









### **Typologies - Streets**



## TYPOLOGIES\_STREETSCAPE

- Designed with coordination with the City to create serviceable, habitable streets that have high functional and aesthetic outcomes.
- They are an evolution of the design intent expressed in the LSP.
- Each street typology is distinct to itself in terms of its functional requirements, with a standard minimum aesthetic being applied to all streets.
- The streetscape designs promote shared surfaces where possible, and a low speed environment to encourage pedestrian and cycling emphasis over vehicular use



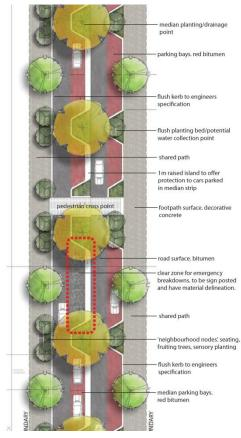
streetscape typologies location plan




### **Typologies - Streets**



## (C) TYPOLOGIES\_STREETSCAPE



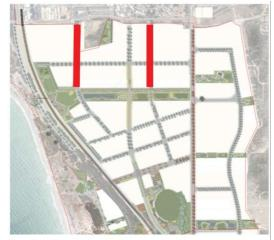












location plan



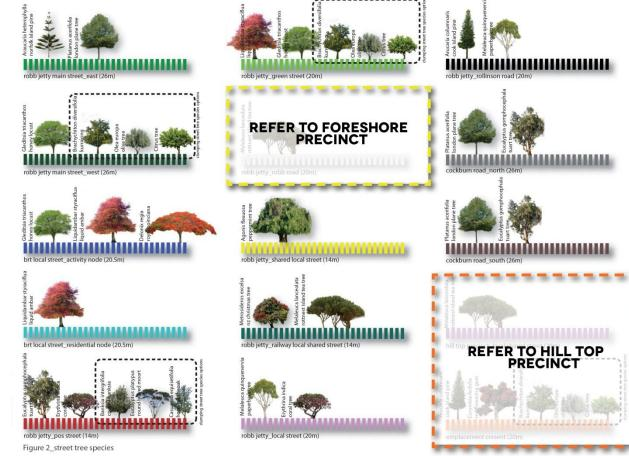
### **Typologies - Streets**



## TYPOLOGIES\_STREETSCAPE TREE HIERARCHY

PRDG Extract\_street tree hierarchy plan







**Typologies - POS** 

# (C) TYPOLOGIES\_POS





### **Typologies - POS**



### Robb Jetty\_Beachside Plaza

The 'Beach side Plaza' is to have species endemic to Western Australia to help establish a healthy dunal system and a strong coastal sense of place.

Area	Туре	Genus species	Common Name	WA Native or Exotic Notes				
Beachside Plaza		Angianthus cunninghamii	Coast Angianthus	WANative				
	1	Atriplex cinerea	Grey Saltbush	W A Native				
		Oleania axillaris	Coastal Daisybush	WANative				
		Spinifex hirsutus	H airy spinatex	WA Native				
		Spinifex longifolius	Beach Spinifex	WANative				
		Sporobolus virginicus	Salt wat er couch	WA Native				
		Threlkeldia diffusa	Coast Bone fruit	WANative				



\_\_\_ pre-approved species list

design intent statement

design intent statement

Robb Jetty_Heritage Plaza & Main	Street	
----------------------------------	--------	--

The Robb Jetty Main Street and Heritage Plaza are to have a mix of Western Australian native and exotic plant species to create a colourful, vibrant precinct that draws on both the indigenous and European history of the site.

The plant species should thrive in an urban environment, have a connection to the coastal species but also be more formal in their presentation. Year round colour throughout the various species is recommended.

Area	Туре	Genus species	Common Name	WA Native or Exotic	Notes
Main Street & Heritage Plaza	Small Shrub to 1 m	Westringia dampieri	Coastal Rosemary	WANative	
		Rosmarinus officinalis	Rosemary	Exotic	Edible
		Rhagodia spine scens	Creeping Saltbush	Australian Native	
		Callistemon viminalis	D warf Bottlebrush "Tom Thumb"	WA Native	1
		Leuchophyta brownii	Cushion Bush	WA Native	
		Pimelea ferruginea	Pink Rice Flower	WA Native	
	Medium Shrub to 2m	Atriplex nummularia	Saltbush		
		Atriplex cinerea	Grey Saltbush	WANative	
		Alyogyne hakeifolia	Native Hibiscus	WA Native	
		Chamelaucium uncinatum	Geraldton Wax	WA Native	
		Callistemon glaucus	Albany Bottlebrush	WANative	
	Large shurbs 2m+	Hakea laurina	Pincushion Hakea	WANative	
		Callistemon glaucus	Albany Bottlebrush	WANative	



Note : The species list is a pre-approved list only. Additional species would be acceptable subject to sign off from the local authority.



PRDG Extract\_POS planting species

\_\_\_ pre-approved species list





1.0 General Specification

2.0 Selections

#### 1.0 General Specification and Requirements

#### Part 1 - Vision

To create a vibrant landmark destination that is connected, diverse and accessible.

ITEM	FUNCTION	DESIGN INTENT	CONSIDERATIONS/OBJECTIVES					
1.0	Furniture and Fixtures							
1.1	Generally 'Furniture and	Provide elements that embody the industrial	Ensure that the significant coastal exposure of this precinct is addressed in both material selection and furniture placement					
	Furniture and Fixtures' refers to all outdoor furniture and fixtures included within the public realm intended for public use.	and military heritage of the area through form and material selection	Ensure that potential vandalism issues are addressed to minimise on-going maintenance costs					
		Ensure appropriate	Comply with all relevant Australian Standards					
		placement of thematic selections as per Parts B and C of the PRDG. These elements are critical to establishing the identity of each precinct and sub- precinct	Ensure all furniture and fixtures are readily available from local suppliers or distributors.					
			Custom elements must: - use readily available local materials - meet all construction and safety standards - meet the thematic requirements set out in this document - minimise maintenance - embody design excellence					
			Equal access should be considered in the selection of furniture. Preference will be given to furniture that is accessible for wheelchair-bound visitors.					
			Furniture is to be located where appropriate for its function. CPTED principles to be considered in the placement of furniture.					
			Preference will be given for furniture designs that employ sustainable materials					





#### Seats and Tables



#### DESIGN INTENT

• To contribute to the character of the precinct through material selection whilst being robust with a long life cycle

#### CONSIDERATIONS/OBJECTIVES

- Incorporate the character intent of the precinct/subprecinct within the fumiture selection
- Ensure seats and table material is of an appropriate durability for location
- Should have strong correlation to benches and streetscape furniture suite

#### MATERIAL OPTIONS

Steel

- FINISH
  - Hot Dip Galvanised steel
  - Stainless Steel
  - Aluminium
  - Honed concrete
- Oiled



- typical bench seat for:
- + main street west
- + main street east
- + heritage plaza



typical bench seat for: • heritage plaza

+ green link plaza







typical custom bench seat for: + beach side plaza





#### **Drainage Basins**

ROBB JETTY MAIN ST	BRT LOCAL ROAD	COCKBURN ROAD	GREEN ST	POS ST	LOCAL STREETS	RAILWAY ROAD	ROLLINSON ROAD	LANE WAYS	<b>BEACH SIDE PLAZA</b>	DISTRICT PARK	HERITAGE PLAZA	WEST GREEN LINK	<b>GREEN LINK PLAZA</b>	<b>GREEN LINK WEST</b>	<b>GREEN LINK EAST</b>	FORESHORE PARK	MCTAGGART PARK
										~			~	~	~	~	~
	ADDRESSED?											YE	S / N	10			



#### DESIGN INTENT

 To provide locations for water inundation that assist with the development functionality with a naturalistic aesthetic, and helps promote flora and fauna diversity.

#### CONSIDERATIONS/OBJECTIVES

- Public health and safety
- Should be meet Australian Standards
- Consider pedestrian networks
- Ensure planting selections are able to withstand water inundation
- Ensure planting selections promote diversity and encourage fauna habitation.
- Ensure design promotes the themes of the precinct or sub-precinct
- Ensure adequately lit, using sustainable lighting sources, to allow night activation
- Ensure standing/still water is filtrated
- Consider water circulation





#### Swales

ROBB JETTY MAIN ST	<b>BRT LOCAL ROAD</b>	COCKBURN ROAD	GREEN ST	POS ST	LOCAL STREETS	RAILWAY ROAD	ROLLINSON ROAD	LANE WAYS	<b>BEACH SIDE PLAZA</b>	DISTRICT PARK	HERITAGE PLAZA	WEST GREEN LINK	<b>GREEN LINK PLAZA</b>	<b>GREEN LINK WEST</b>	<b>GREEN LINK EAST</b>	FORESHORE PARK	MCTAGGART PARK
~			~	~	~	~	~										
ADDRESSED?												YE	S / N	10			

#### DESIGN INTENT

• To provide locations for water inundation that assist with the development functionality with a naturalistic aesthetic, and helps promote flora and fauna diversity.

#### CONSIDERATIONS/OBJECTIVES

- Public health and safety
- Should be meet Australian Standards
- Consider pedestrian networks
- Ensure planting selections are able to withstand water inundation
- Ensure planting selections promote diversity and encourage fauna habitation.
- Ensure design promotes the themes of the precinct or sub-precinct
- Ensure adequately lit, using sustainable lighting sources, to allow night activation
- Ensure standing/still water is filtrated
- Consider water circulation

### Summary

- Public Realm Guidelines are one of many options available to assist in delivering successful public realm environments
- Public Realm Guidelines are intended to complement the existing targeted policies and guidelines already in place by bringing together a complete set of design principles and considerations as pertains to a particular area within one document.
- They are about collaboration to create influence and legacy and to shape all of the most important parts of our cities and towns





